
Ether, air, fire, water, earth, planets, all creatures, directions, trees and plants, rivers and seas, are organs of the supreme Lord's body.

– Bhāgavata Purāṇa



The Big Questions

- 1. What is 'sacredness'?
- 2. How does the land become sacred?
- 3. How do sacred sites and pilgrimage networks connect with the life and culture of the people?
- 4. What role did sacred geography play in the cultural integration of the Indian Subcontinent?



LET'S EXPLORE



Do any of the pictures look familiar to you? Can you name similar places found in your neighbourhood?

What is 'Sacredness'?


Sacredness can have many meanings. In the limited context of this chapter, sacredness is finding something of deep religious or spiritual significance, worthy of respect and reverence, holy or divine. But what is this 'something'? It can be a special location or shrine that evokes such deep feelings, high thoughts or emotions. It can also be, as we will see in this chapter, a journey of a special kind (often called a 'pilgrimage'), the route the journey takes, or even the very land covered.

Sacredness, therefore, is not just connected with religion and spirituality, but also with geography, all sorts of traditions, and, in the case of India, with something more that we will discover soon.

Let us focus on sacred places first. You will find that almost every school of thought and religion in India has its own sacred places.











The places in these pictures are revered by followers of Islam, Christianity, Judaism and Zoroastrianism—religions that originated outside India. People visit or congregate in these places for prayer and worship. Followers from other faiths also visit them, as can be seen at the Dargah Sharif of Ajmer (Rajasthan) or the Velankanni Church in Tamil Nadu. People go on pilgrimages to these shrines on special occasions.

Naturally, when we turn to religions that originated in India, we find that they have many more sacred sites. In the case of Buddhism, those are often places that were visited by the Buddha or where his relics are kept. Among them is the Great Stūpa at Sanchi (Madhya Pradesh), which is a **relic** stūpa (you saw this in the chapter on 'The Rise of Empires'), and the Mahabodhi Stūpa in Bodh Gaya (Bihar), where, according to Buddhist tradition, the Buddha attained enlightenment. They are important sites for pilgrims; Bodh Gaya, for instance, receives more than four million visitors every year.

Sikhism. takhts In are seats or centres of spiritual authority — for example, the Takht Sri Patna Sahib (in Patna), the Akal Takht (part of the Golden Temple at Amritsar, see Fig. 8.3), and Takht Sri Keshgarh Sahib (at Anandpur). Sikhs aspire to undertake pilgrimages to these



Fig. 8.3

places at least once in their lifetimes, as they are associated with important Sikh Gurus and therefore have special significance. In addition, Sikh tradition records pilgrimages conducted by several Gurus, such as Guru Nanak, to places like Haridwar, Prayag, Mathura, Varanasi, Ayodhya, Puri and many more, besides a few Muslim shrines.

Pilgrimage: A journey to a sacred place that is significant within a religion or belief system.

Shrine:

A place regarded as holy because of its associations with the divine, a sacred relic, or a spiritual figure.

Relic:

A part of a saint's or other spiritual figure's body or sometimes to one of their belongings kept as an object of reverence.



Tīrtha: Literally, a place where one can cross a river or other body of water. Symbolically, it becomes a place where one can cross from the ordinary worldly life to a higher, spiritual life. Such places are held in high reverence and regarded as sacred. India has, for ages past, been a country of pilgrimages. All over the country, you find these ancient places, from Badrinath, Kedarnath and Amarnath, high up in the snowy Himalayas down to Kanyakumari in the south. What has drawn our people from the south to the north and from the north to the south in these great pilgrimages? It is the feeling of one country and one culture.

— Jawaharlal Nehru, 1961

Pilgrimages

Many Indians undertake *tīrthayātrās* or pilgrimages to various sacred sites (*tīrthas*) during their lifetime. This ancient and continuous tradition of pilgrimage is not just a physical journey but also an inner journey that requires a specified code of conduct.

For at least 3,000 years, and with no modern means of transportation available, Indians have been crisscrossing the Subcontinent, resulting in its entire geography being considered sacred. We will return to this soon.

Here's an excerpt from the writings of Dharampal, a historian and thinker:

"I was travelling from Gwalior to Delhi ... when I met a group of people ... about twelve of them, some three or four women and seven or eight men ... They said that they had been on a pilgrimage, three months long, up to Rameswaram, among other places. They came from two different villages north of Lucknow. They had various bundles of things and some earthen pots with them ... They had taken all the necessities for their food—atta, ghee, sugar—with them ... I asked them, "You are going to Delhi now?" "Yes!", they replied. "You will stop in Delhi?" "No, we only have to change trains there. We're going to Haridwar! ... We don't have time ... We have to go to Haridwar. And then we have to get back home."

LET'S EXPLORE

- Read the excerpt. What are your observations? Locate the route the group must have taken from Rameswaram to Haridwar. Why do you think the group was going straight to Haridwar instead of stopping at Delhi?
- **6**
- → In ancient times, when people were travelling from Madurai in Tamil Nadu to Varanasi in Uttar Pradesh, what languages would they come across? How would they communicate with people in those places? Where would they stay? What food would they eat?

In the Jain tradition, the *tīrthas* are associated with places where the **Tīrthankaras** attained liberation or where significant events of their lives occurred. Trees, ponds, hills and mountains that the Tīrthankaras visited or meditated at are also considered sacred. Examples of such places include Mount Abu, Girnar and the Śhatruñjaya hill in Saurashtra (Gujarat).

Another example is the pilgrimage to Sabarimala temple (Kerala), dedicated to the deity Ayyappa, which draws over ten million devotees every year. This hilltop shrine was traditionally

reached by an immensely difficult trek through hills and forests. Such a challenging approach, common to many hilltop or mountain shrines all over the country, symbolises the difficulties of the inner path, with natural landmarks along the route being considered sacred.

Fig. 8.4. Pandharpur wārī, an 800-year-old tradition in Maharashtra. Warī means a pilgrimage that is held regularly, in this case annually. Pilgrims walk in large groups for 21 days to the famous Vithoba temple in Pandharpur.



Tīrthankara:
Literally,
someone
who makes a
tīrtha, that is,
who guides
the crossing
from ordinary
to higher life.
In Jainism, the
Tīrthankaras
are the
supreme
preachers of
dharma.

Our Cultural Heritage and Knowledge Traditions 8 – How the Land Becomes Sacred

More sacred sites

Hindu and many folk and tribal belief systems go further. In Grade 6 we learnt that in such belief systems, people regard elements of Nature, such as mountains, rivers, trees, plants and animals, and sometimes stones too, as sacred. In Hinduism, for instance, this includes countless geographical sites or features of Nature, such as specific mountains, rivers and forests, which are regarded as particularly divine and are worshipped as deities; many rivers are regarded as devīs, while some species of trees, animals and plants are particularly holy.

This tradition comes from the perception of a divine presence in all of Nature. Ultimately, the whole of planet Earth is considered sacred—she is Mother Earth or Bhūdevī.



Fig. 8.5. In this image, Viṣhṇu in the form of his boar avatar crushes a demon and saves Bhūdevī (Mother Earth), shown here sitting on his elbow (from the Belur temple, Karnataka)

Here are a few more examples of such traditions:

- The Niyam Dongar hill in the Niyamgiri Range of Jharkhand is sacred to the Dongria Khond tribe. They believe that the hill is the abode of Niyam Raja, the supreme deity who provides everything they need for sustenance. Cutting trees here is prohibited and considered a sign of disrespect to the deity.
- In the early 2000s, the Government of Sikkim identified several sacred mountains, caves, lakes, rocks and hot springs that were to be protected against all forms of damage.
- In the Nilgiris of Tamil Nadu, the Todas, a tribal community, regard many mountain peaks as sacred and associate them with their gods. To them, this sense of sacredness extends to many plants (which often become part of their rituals), Shola forests, wetlands, and even specific stones and individual trees.

Our Cultural Heritage and Knowledge Traditions 8 – How the Land Becomes Sacred

Becoming Aware of Sacred Geography

Some sacred places are marked on the map (Fig. 8.6) given on the next page. Though spread all over India, they are also interconnected. For example, some Hindus aspire to do the *chār dhām yātrā*, and those four sites appear to have been deliberately

located in the southern, northern, eastern and western corners of India! A similar aspiration exists with respect to the 12 *jyotirlingas*, which are considered highly auspicious. The 51 Shakti pīthas, too, cover the entire map of India (even parts of present-day Bangladesh and Pakistan). And there are many more regional networks.

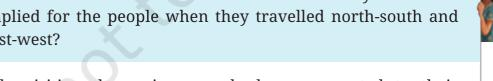
These networks crisscross India's length and breadth, creating a sacred geography. As a result, the land itself becomes sacred.

The 12 *jyotirlingas* are sacred shrines dedicated to Shiva. a major deity of Hinduism. Each shrine has its own unique mythology and name.

There is a story about the 51 Shakti pīṭhas. Shakti, the divine mother in the form of Satī, and her consort, Śhiva, were insulted by her father. An angry Satī immolated herself. Shiva was so livid that he took her body and refused to allow the last rites. Shiva's anger was dangerous for the world and the cosmos. So Viṣhṇu used his chakra to cut up Satī's body. The Shakti pīṭhas are the places across the Subcontinent where the body parts of the divine mother fell one by one. The symbol behind the story is clear: the whole land becomes the body of the divine mother.

LET'S EXPLORE

Note the locations of the *chār dhām*. What do you think it implied for the people when they travelled north-south and east-west?



While visiting the major sacred places connected to their respective faiths, pilgrims would naturally cover the geography of India. They would come across diverse languages, customs, clothing and foods along the way, but would notice the commonalities too.



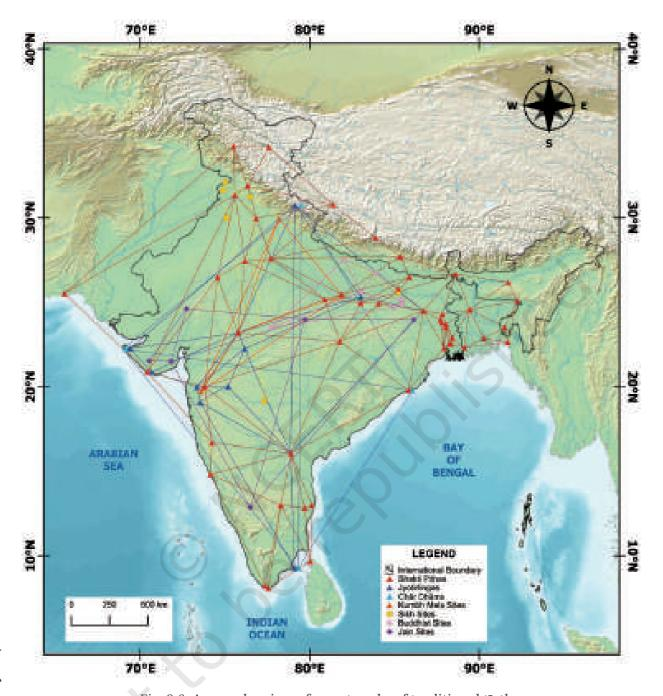


Fig. 8.6. A map showing a few networks of traditional tīrthas.



LET'S EXPLORE

Can you identify the names of a few traditional *tīrthas* given in the map above? You can refer to the political map at the end of the book for help.

Why did people travel such long distances? Apart from religious motivations, some, like merchants and traders, travelled to exchange goods; others travelled to discuss, debate and popularise their beliefs or to learn and study from eminent teachers in different parts of the country. However, though they were travelling for different purposes, their routes often converged. Discussions and debates, sharing of goods, experiences, and tales, enriched everyone. New ideas emerged, and old ones were adapted. This complex process became a major factor in the cultural integration of the Indian Subcontinent.

Sacred Ecology

Tīrthas are usually located on the banks of a river or a lake, in a forest or on a mountain. As we saw above, the natural landscape itself is thus seen or perceived as sacred space, or *puṇyakṣhetra*. This perception has helped us to protect and preserve Nature, since we are not distinct from her. So geography, culture and spirituality fuse together in these *kṣhetras*.

Rivers and sangams (confluence of rivers)

Rivers have been worshipped in India since Vedic times. The $nad\bar{\imath}stuti\,s\bar{\imath}kta$ of the Rigveda is a hymn $(s\bar{\imath}kta)$ in praise of (stuti) rivers $(nad\bar{\imath})$ that invokes 19 major rivers of ancient northwest India. Even today, many rituals involving water invoke the presence of some of the most important rivers of India:



gange cha yamune chaiva godāvarī sarasvatī narmade sindhu kāverī jalesmin sannidhiṃ kuru

Ganga, Yamuna, Godavari, Sarasvati, Narmada, Sindhu, and Kaveri, may you manifest in this water.

Those rivers have been lifelines for the Indian civilisation. Their sources, tributaries and the places they flow through are often regarded as sacred too, and are visited by many pilgrims. In local languages, these rivers are referred to with respect—for instance, 'Ganga ji' or 'Yamuna ji'.

DON'T MISS OUT



- Prayagraj hosts the **Kumbh Mela** every six years. Prayag is located at the confluence of three rivers Ganga, Yamuna and the invisible Sarasvati. A few years ago, UNESCO listed the Kumbh Mela as an 'intangible heritage of the world'.
- ♦ An estimated 660 million people participated in the Kumbh Mela of 2025. What proportion of the population of India is this?

Kumbh Mela

The *Kumbh Mela* originates in the legend of *amṛita manthana*. The *devas* and *asuras* (i.e., more or less, gods and demons), traditional enemies, for once joined forces in churning the cosmic ocean to extract amṛita, the divine nectar that would give them immortality. To prevent the asuras from getting the *amṛita*, Viṣhṇu, in the form of Mohini, a beautiful lady, snatched the pitcher or kumbha which contained the *amṛita*. In the process, a few drops fell over four places — Haridwar, Prayagraj, Nashik, and Ujjain. These are the places where the Kumbh Mela has been held, and a dip in the rivers there during a prescribed period is considered most auspicious.



Fig. 8.7



How do you think these sacred places are connected with the people's economic lives and activities? Draw a mind map to trace these connections. (*Hint*: The pictures above can provide some clues.)




Fig. 8.8

Mountains and Forests

All over the world, mountains are often associated with legends, deities or heroes. Also mountains are seen as a symbolic gateway from earth to heaven because of their height. That is why many *tīrthas* and temples in India are located on hilltops, as the physical journey to these peaks is seen as a symbolic journey to reach the divine. People would undertake arduous walks through mountain trails to those sites and shrines, which tested not only their physical abilities but also their mental strength. Today, such places are often accessible through roads and other modes of transport.




Fig. 8.9

Trees, Forests and Sacred Groves

In many parts of India, trees are adorned with offerings like turmeric and *kumkum*. One species of fig tree commonly called 'peepul' (or 'pipal'), 'bo tree' or 'bodhi tree' (*aśhvattha* in Sanskrit) is sacred to Hinduism, Buddhism, Sikhism and Jainism. In fact, its botanical name is *Ficus religiosa* (literally, in Latin, the 'religious' or sacred fig tree).



Fig. 8.10. The tree in the Mahabodhi Temple at Bodh Gaya is often cited as a direct descendant of the original tree under which, according to Buddhist tradition, the Buddha attained enlightenment—hence the names 'bodhi tree' and 'Bodh Gaya'.

In Grade 6 we read about the two epics of India, the Mahābhārata and Rāmāyaṇa. These texts have vivid descriptions of pilgrimages undertaken and places visited, and of sacred rivers, forests and mountains. In almost every region of India, numerous rural and tribal traditions claim that the heroes of these texts passed through their locality, with shrines often marking such passages. Such legends allowed a wide diversity of communities to make the two epics their own.



Fig. 8.11. A shrine in Bastar, Chhattisgarh, celebrating Rāma's passing through the area



Fig. 8.12. A seal from Mohenjo-daro

Observe this seal from Mohenjo-daro. Can you recognise the leaves at the top? As you can see, the peepul tree has been an important part of India's cultural geography for millennia.



THINK ABOUT IT

Many parts of the peepul tree have medical uses: the leaves are used to treat some skin ailments while the bark is useful for stomach ailments. Since it stays green almost through the year, it provides food and shelter to many types of birds and other animals.

Over time, many rural and tribal communities across India decided to protect and preserve some natural forests from harmful activities such as hunting, tree felling or mining. They saw those forests as the abodes of deities—for example, Ryngkew or Basa in Meghalaya. Such special forests are called 'sacred groves' in English (see the table below for a few names in regional languages) and, thanks to their sacred status, have come to shelter great biodiversity of flora and fauna. Many sacred groves are also home to small water bodies and thus help in water conservation.

There were many thousands of sacred groves in India. Sadly, these numbers have been shrinking as people have started encroaching on them for various purposes, from agriculture to industry. Still, sacred groves continue to be protected in many regions of India.



Fig. 8.13. Kalkai temple, Mulshi, Maharashtra



Fig. 8.14. Mawphlong, Shillong



Fig. 8.15. From the sacred groves of the Bhils



Fig. 8.16. Udaiyankudukadu Karumbayiramkondan, Tamil Nadu

Given below are the names of a few sacred groves in a few regional languages of India. Can you add to this?

Malayalam	kāvu
Tamil	kovilkādu
Kannada	devare kādu
Marathi	devarāī
Khasi (Meghalaya)	khlaw kyntang
Hindi (Himachal Pradesh)	dev van
Jharkhand	sarnā
Chhattisgarh	devgudi
Rajasthan	oraņ

In Tamil Nadu, local chronicles highlight the relationship between the deity of a sacred grove, Nature and humans. One such chronicle in the Thanjavur District states that the groves' deities protect fruit bats, which are regarded as sacred – spotting one of them is considered auspicious. Besides, bats play a critical role in the pollination of flowers and in the dispersal of seeds. Sacred groves thus evolve a harmonious relationship between the deity, the ecosystem, and humans.

From pilgrimage to trade

Pilgrims encounter traders and merchants along their journey. This interaction benefits both groups. Pilgrims need various items, which traders can provide. As a result, the pilgrimage routes and the trade routes often overlap. Some traders might also double as pilgrims, taking their wares to distant towns and cities while visiting sacred sites and shrines.



Fig. 8.17

What routes did those traders use in ancient India? Revisit the map of trade routes (Fig. 5.5) in the chapter 'The Rise of Empires'. Uttarapatha was a major trade route connecting the north-western and eastern parts of the Subcontinent; the Dakṣhinapātha went from Kaushāmbī through Ujjayinī (Ujjain) to Pratiṣhthāna (Paithan). As you know, some of the goods traded along these routes included precious stones like shells and pearls, coins, gold and diamonds, as well as cotton, spices, and sandalwood.

LET'S EXPLORE

Take a sheet of transparent paper that can be used for tracing. Trace a map of the trade routes from the chapter 'The Rise of Empires'. Place it on top of the map of the important *tīrthas*. What do you observe?



Sacred Geography beyond India

The concept and practice of sacred geography are not unique to India. Ancient Greece had many sacred landmarks, from mountains to sacred groves. The Native Americans used to have a special bond with Nature, which they viewed as sacred. The Maoris, the indigenous people of New Zealand, regard the Taranaki Maunga mountain as their ancestor and therefore as sacred; after many representations by the Maoris, a law recently granted this mountain the rights and responsibilities of a human being—an acknowledgement of the Maori worldview. The elders of the community represent the voice of the mountain or river threatened with destruction. This ensures that the sacred places are not exploited and degenerated.

Restoring and conserving the sacred

The state of the s

THINK ABOUT IT



Fig. 8.18

Look carefully at these pictures of places and animals that are considered sacred. The Yamuna in the north, the Mahanadi in the east or the Kaveri in the south are all sacred rivers. How come they have become so polluted? Are there sacred places in your locality or region that have been similarly polluted or degraded by human activity? Whose responsibility is it to preserve the sanctity of our sacred places? Discuss in class.

A harmonious relationship that once existed between people and the sacred geography sustained Indian civilisation over millennia, creating values that were shared all over the Subcontinent. But today it is under great strain.

Sacred geography continues to be relevant today. When there is a conflict in our relationship with Nature, when a river is overexploited to the point of disappearance, or a sacred mountain is challenged with competing ideas of development, people have spoken up to protect their environment, their deities and values. At a time when sustainability has become a global issue, a worldview that embeds sacred geography has a significant contribution to make.

Before we move on ...

- → All religions in India have their sacred places dotted over the landscape. In Buddhism, Jainism and Sikhism, such places are usually associated with some of the great figures in these belief systems.
- Hinduism has dense networks of pilgrimage sites, covering the entire geography of India. The practice of pilgrimage is interwoven with the lives of people, as it serves the individual development and spiritual growth, but also the socio-economic purposes of trade expansion and pan-Indian cultural integration.
- → In many Hindu, tribal and folk traditions, the very land is perceived as sacred.
- Our sacred places are being polluted owing to widespread neglect and a lack of concern. It is our duty to protect our national heritage, as our Constitution also reminds us.

Questions and activities

- 1. Read the following statement by a well-known environmental thinker, David Suzuki:
 - "The way we see the world shapes the way we treat it. If a mountain is a deity, not a pile of ore; if a river is one of the veins of the land, not potential irrigation water; if a forest



is a sacred grove, not timber; if other species are biological kin, not resources; or if the planet is our mother, not an opportunity—then we will treat each other with greater respect. Thus is the challenge, to look at the world from a different perspective."

Discuss in small groups. What do you think this statement means? What implication does it have for our actions with respect to the air, water, land, trees and mountains around us?

- 2. List the sacred sites in your region. Enquire into why they are considered sacred. Are there stories connected with these sacred places? Write a short essay of 150 words. (Hint: You could speak to elders in your family and community, discuss with your teacher, read books and articles, etc., to gather relevant information.)
- 3. Why do you think natural elements like rivers, mountains and forests are considered sacred for the people? How do they contribute to our lives?
- 4. Why do people visit a tīrtha or other sacred sites?
- 5. How did the ancient pilgrimage routes help in fostering trade during those times? Do you think the sacred sites help in developing the economy of the region?
- 6. How do sacred places influence the culture and traditions of the people living near them?
- 7. From the various sacred sites of India, select two of your choice and create a project explaining their significance.
- 8. What is the two-fold significance of a *tīrthayātrā* or a pilgrimage?